# Seasonal Variation in Spider Population in the Semi Arid Area of North Gujarat

# M.B. Patel<sup>1</sup> and M.I. Patel<sup>2</sup>

<sup>1</sup>Department of Biology, Navyug Science College, Surat, India. <sup>2</sup>Principal M.N. College, Visnagar (Retd.), India.

(Received: 03 June 2012; accepted: 29 June 2012)

Ecological study of spiders was done in Mehsana district(23° 02' to 24° 09' North latitudes and 71° 26' to 72° 51' East longitudes). Their collection was done from different habitat of four different sites for two years. Study area comes under semi arid climate. Its vegetation region has been classified as "Indian desert". Pit-fall trap methods as well as Sweeping method were applied for spider collection. Low species population was available during cold period (December-January) and high in Early Monsoon (June-July). Temperature effects highly and photoperiodism effects moderately on availability of spider species. More number of families also recorded during Monsoon. *Hippasa pisaurina*, Pocock was a predominant species in this area. Species richness was recorded highest during post Monsoon and Early Monsoon. Available different food source from farmland habitat during crop calendar was marked with its dominant role for diversity of spider fauna. But it was observed that use of insecticides in Ravi crops effect on population of spiders due to common agriculture practice. Public awareness about spiders as a bio controller is required.

Key words: Habitat, Monsoon, Agriculture, Species Richness, Temperature.

According to the latest estimates, approximately 37,300 species of spiders belonging to 3450 genera and 108 families are known from all over the world. Over 1000 species of them are so far known from the Indian sub continent (Smith 1982). Investigation on spider is very important because it is a best biological controller (Wheeler 1973; Turnbull 1973). It is a best adaptive creature to nature. They found extensively in fields, thick forest floors, gardens, tree trunks, human habitation, mostly in deserted buildings, in creeks of wall, under stones, loges, ground, etc.

A new multidisciplinary science that has developed to deal with the crisis is conforming biological diversity or conservation biology. With respect to this we have selected the topic which is less attended by scientist and naturalists. **Study Area** 

The state of Gujarat is situated on the West coast of India and lies between latitudes  $10.1^{\circ}$  N and  $24.7^{\circ}$ N and longitudes  $68.4^{\circ}$  E and  $74.4^{\circ}$  E (Fig. 1). The main land is almost flat plain made up of alluvial soil and some sandy soil in the North. The climate of north Gujarat is tropical in nature as the tropic of cancer passes through it. There is a large spatial and temporal variation in rain fall. Area Mehsana district ( $23^{\circ}$  02' to  $24^{\circ}$  09' North latitudes and  $71^{\circ}$  26' to  $72^{\circ}$  51' East longitudes) of Gujarat

<sup>\*</sup> To whom all correspondence should be addressed. Mob.:+91-9099877878

 $E\text{-mail:dr.manisha\_patel@yahoo.com}.$ 

was selected for study. Total different four sites were selected for collection with respect to different habitat: urban area, hilly forest area, crop field area, open westland area. Winter (November- January) is a period of cold and summer (February-June) is a hot period in the district. Monsoon starts during June and extends up to October. Average % relative humidity ranged 43.57 to 86.60 during study period (Table 1., Fig. 2). Average highest rainfall remained during Late Monsoon (321mm) and low during Post Monsoon (25mm). Moisture status was remained dry during Winter and Early Summer but varied during Late Summer and Post Monsoon (Table 2). Winter has very short photoperiod (average 11-19 hrs) and later on it increases. Highest photoperiodism remains during Early Monsoon (average 14-12 hrs). Vegetation of a district has been classified as "Indian desert" by Clarke (1898). Various types of crops grown. Sowing and harvesting seasons of cereals and pulses in a study area spread almost entire year, except April, May, June and September (Table 3).

Insect fauna was observed in luxurious number and variety during Monsoon. Some of them are the pest of cereals and pulses. Total 37 insectivorous bird species was seen during study period.

There are six seasons in this area. Summary of each season of a district is given in a (Table 4). It gives climatic condition and a specific remark of each season.

### METHOD

Spiders were collected mostly by hand. Searching was done by jerking the twigs of trees and bushes, keeping inverted open umbrella below to collect fallen spiders. They were kept in plastic tubes (5cm x 2cm) containing 70% ethanol and a slip indicating date and place etc. They were also collected by pit-fall trap method and sweeping method. Pit-fall trap method helps to capture nonweavers. Ditches (10 to 15 cm) were made and put the plastic dish (10 cm wide) filled with ethylene glycerol. Sweeping method was operated at early morning or at evening. The sweeping net (60 cm long and 24 cm wide) was operated at crop fields, farms, or ground and tall grasses. Spiders from net were collected and preserved in the containers. Identification key was adopted (Patel 1985).

#### Formulae used to study

Percent Species	= number of species
Richness	found in a particular
	sites or month

Total number of species found

Seasonal Index (SI)	= monthly average	X 100
	Sum of monthly average	A 100
Similarity (sim) =	2c A+B	

Where A= number of species in area "A", B=number of species in area "B", C= number of species Common to "A" and "B".

#### **RESULTS AND DISCUSSION**

#### **Preference of habitat**

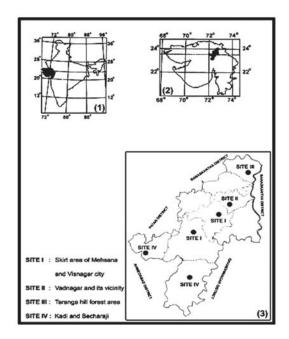


Fig. 1. Map of the study area.

- 1. The Gujrat State within India.
- 2. The Mahsana region within Gujrat.
- 3. The Mahsana District indicate Sites.

Season	Available Species	Average Temp.°C	% Humidity	Rainfall in mm	Photo periodHrs
Winter	18	20.51	50.58	0	11 19
Early Summer	23	22.41	50.19	0	12 10
Late Summer	49	31.69	43.57	140	13 11
Early Monsoon	58	31.64	77.66	271	14 12
Late Monsoon	46	28.79	86.60	321	13 14
Post Monsoon	61	27.13	63.10	025	12 15

 Table 1. Available spider species and their relation with climatic condition in a study area with r value \*.

\*Calculative Values based on species population of spiders Vrs. different factors

Factors	r Value	Conclusion
Available Sps. Vrs. Average temp.	+ 0.85	Fairly Correlated
Available Sps. Vrs. % Humidity	+ 0.48	Low Correlated
Available Sps. Vrs.Rainfall	+ 0.52	Moderate Correlated
Available Sps. Vrs Photo Periodism	+ 0.70	Moderate Correlated

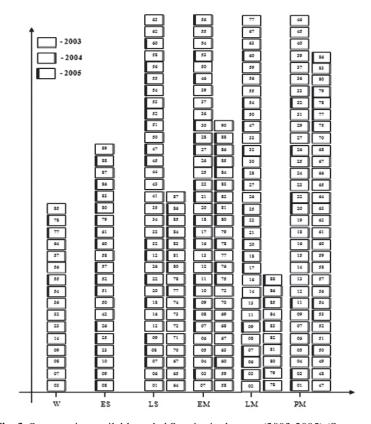


Fig. 3. Season wise available coded Species in the area (2003-2005) (Summary)

	jeurs	•		
Season	Clima	Climatic Condition Years		
	2003	2004	2005	
Winter	Dry	Dry	Dry	
Early summer	Dry	Dry	Dry	
Late summer	Dry	Humid	Dry	
Early monsoon	Humid	Per humid	Humid	
Late monsoon	Humid	Humid	Humid	
Post monsoon	Dry	Semi dry	Dry	

 Table 2. Moisture status during different vears\*.

\*Note: The moisture status for a month is categorized by the following formula,

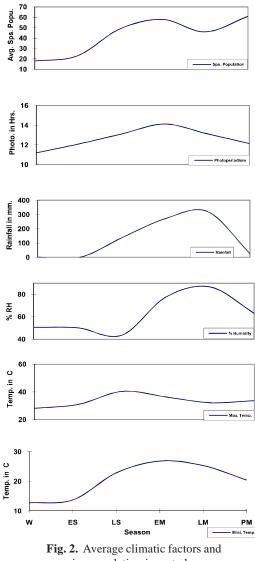
 $\begin{array}{l} Dry - P{\leq}2T\\ Semi \; dry - P{>}2T \; or \; {\leq}3T\\ Sub \; humid - P{>}3T \; or \; {\leq}4T\\ Per \; humid - P{>}4T \; or \; {\leq}5T\\ Humid - P{>}5T \end{array}$ 

Where P stands for the monthly precipitation in mm and T stands for the monthly mean temperature in degree centigrade.

Name of	Month of	Month of
the crop	Sowing	Harvesting
Bajari	Jul.	Oct.
Castor	Aug.	Jan.
Cotton	Jul.	Feb.
Jowar	Aug.	Dec.
Mustard	Oct.	Jan. – Feb.
Paddy	Jul.	Oct. – Nov.
Rape	Oct.	Jan. – Feb.
Tobacco	Aug.	Feb. – Mar.
Tur	Jul.	Nov. – Dec.
Wheat	Nov.	Mar.

**Table 3.** Crop calendar(Related to spider fauna).

Total 1200 specimens were collected. Out of total collected samples 551 samples were from Farmland, 321 from Wetland, 216 from Wasteland and 120 samples from houses (Table 5). Collected samples belong to 18 families (Table 6). Family Lycosidae and Therididae prefer wetland. Arenididae family is restricted to farmland only, other members of family Oxyopidae and Thomicidae were also found in Farmland habitat. Members of families Heteropoidae and Eresidae



species population in a study area

prefer Wasteland ecosystem. But members of Pholicidae were marked in a human habitation, especially at the corner side of the houses (Table 6). *Nescona theis*, *Oxyops ratna and Tibellus pateli* prefer vegetative farmland habitat near wasteland area. Similarity index shows that there was a high degree similarity between farmland and wetland species, but no similarity among habitat between farmland and westland due to variation in vegetation (Table 7).

#### Season variation

Fig. 2. shows season wise available samples within three years (2003-2005) in a study

Season & Month	Climatic condition	Remarks
1. Winter Dec. to Jan.	Period of cold weather	Highly available
Dec. to Jan.	The sky remains clear Precipitation of rainfall is rare	Avian Fauna
2. Early Summer	Starting period of warm weather	Harvesting
Feb. to Mar.	Summer starts from late Feb.	Period for
	Transitional period between Winter and Summer	Ravi crop
	Nights remain cool & days warm	
	Usually sky remains clear but some time clouds were seen	
	Dry period	
	Rainfall was hardly recorded	
3. Late Summer	Period of warm and dry weather	Very hot
Apr. to May	Temperature did not drop bellow 17º C	season,
	Dry period	Open
		farmlands
4. Early Monsoon	The South-West Monsoon starts from late Jun.	Availability of insects
Jun. to Jul.	Climate was humid but it was per humid in 2004	(larval stage) was high
5. Late Monsoon Aug. to Sep.	Climate was more variable, humid to dry number of	High
		insect fauna
6. Post Monsoon Oct. to Nov.	A transitional period between the Monsoon & Winter	Sowing period for
	Dry period but it was semidry in 2004	Kharif crops

 Table 4.
 Summary of each season in a Mehsana District.

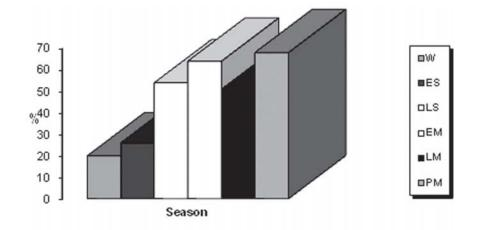


Fig. 4. Season wise Species Richness (SR) in spider's population of the study area.

Habitat	No. of samples	% Selection
Farmland	552	46
Wetland	312	26
Wasteland	216	18
Houses	120	10
Total	1200	100

**Table 5.** Spiders available from differenthabitat within the study area.

area. Year wise as well as in toto of three years indicate that very low species population was available during cold and dry period. i.e. during Winter and Early Summer. Maximum numbers are found during Early Monsoon (412 out of 1200).

There is an influence of average temperature on available species(r=+0.85).It is fairly correlated relative percent humidity dose not effect (r=+0.48). Rain fall is not a direct effective factor but during raining insect fauna and vegetative growth found maximum,so food is the ultimate factor. Very little research has been conducted on the feeding ecology of spiders, perhaps due to

difficulty of observing predation by these vagrant spiders in the field (Bredy 1964). Photoperiodism moderately effects (r=+0.70) because spider groups show both types of activities i.e diurnal and nocturnal. Even web preparation take place at night. Subramanyam(1940)studied on Indian spider and reported that the members of families Argiopidae, Sparassidae, Clubionidae, Psechridae, Lycosidae and Oxyopidae become active at the onset of Monsoon. Scott et al (1983) reported that the population of a family Oxyopidae remained low on cotton before the rain fall but there number increased with the onset of Monsoon. In our collection also it is seen as same as they observed. Barghusen et al (1997) had suggested that temperature has influence on web-building behavior in common house spider Achaearanae *tepidariorum*. They have concluded that spiders are ectothermic in both their metabolic rate and their activity levels vary with temperature. In tropical region effects of temperature was studied by patel and Kareemallah(1989) on two species of pseudo scorpion and observed that the number of hibernation chambers significantly increased the

Family	(Number of samples)			
	Farmland	Wetland	Wasteland	Houses
Amaurobiidae	00	00	026	00
Araneidae	144	00	00	00
Clubionidae	041	00	00	00
Eresidae	00	00	059	00
Gnaphosidae	031	00	00	00
Heteropoidae	00	00	071	00
Lycosidae	031	222	00	001
Oeicobidae	00	00	00	020
Oxyopidae	084	00	00	00
Pholicidae	00	00	00	058
Pisauridae	00	00	009	001
Salticidae	028	00	006	014
Scytodiidae	00	010	00	00
Selenopidae	00	00	00	005
Theridiidae	00	063	00	00
Thomisidae	082	00	00	00
Uloboridae	037	00	00	00
Urocteridae	00	010	027	00
Dried samples*	070	007	018	021
Very small sized sample *	004	00	00	00
Total	552	312	216	120

Table 6. Family wise habitat selection within the study area

Sites	Similarity Index	Degree of Similarity
Site I & II	0.25	High
Site III & IV	0.21	High
Site I & IV	0.13	Moderate
Site II & III	0.12	Moderate
Site II & IV	0.11	Moderate
Site I & III	0.08	Low

**Table 7.** Degree of similarity of habitatpreferred by spiders in a study area

time in culture by factor of low temperature. In the district the daily average minimum temperature during Winter remains below (12.77°c) and maximum temperature (28.25°c) during study period. (Table 1). Average % relative humidity ranged 43.57 to 86.60(Table 1).

Thus it is concluded that in a semi arid zone of north Gujarat, Monsoon is very favourable to spider population due to its variable climatic factors and 'insects' availability. As a biological controller specific species can be helpful to monsoon crops (Kharif crops) to farmers. But use of insecticides to crop may harm to this important population.

# CONCLUSION

Spider is the best biological controller and adaptive creature to nature. Its population ecology is less studied in the past. Study was conducted in a Mehsana district which has semi-arid climatic condition but agricultural ecosystem is well settled. There are six seasons i.e. Winter, Early Summer, Late Summer, Early Monsoon, Late Monsoon, and Post Monsoon. Its moisture status remains dry except Monsoon. Farmland, Wetland, Westland and Human habitation are the most preferable habitat of spiders. Maximum population is found in farmland. Families also show preference. e.g. Family Lycosidae and Theridadae prefer Wetland.

Maximum number of specimens is available during Monsoon due to available variable climate, food and vegetation for shelter. Food is the ultimate factor. Temperature has also effect on population of spiders. Rain fall has no direct effect. Relative humidity has no significant effect.

# ACKNOWLEDGEMENT

We thank, Dr. S.K. Patel, Retired Prof. of Zoology, Department of life Sciences, Bhavanagar University and Retired Prof. B.H.Patel for identification of the samples.

# REFERENCES

- Barghusen, L.E.; Claussen, D.L.; Anderson, M.S. and Bailer, A.J. Effects of temperature on the web- building behavior of the common house spider, Department of zoology, Miami Uni.Oxford, U.S.A. 4-10 (1997).
- Brady, A.R. The lynx spiders of North America north of maxico (Araneae : Oxyopidae) *Bull Mus. Comp. Zool.* 131: 429-518 (1964).
- Chaudhary, F.K. Occurrence of predatory spiders in cotton ecosystem, Int. J. of "Bioscience Reporter"., 2(2): 514-515 (2004).
- 4. Clarke, C.B. Sub Subareas of British India. J. Linn. Soc. 34.(1998).
- Patel, S.K. Spiders of Bhavnagar, Gujarat. Ph.D.Thesis, Bhavnagar Uni. Bhavnagar. (1985).
- Scott, J.W.P.; Smith, J.W. and Parencia, C.R.(1983): Effects of boll weevil (Coleoptera: Curcalionidae) dispause control-insecticide treatments on predaceous arthropod populations in cotton fields. *J.Econ. Entomol.* **76**(1): 87-90 (1983).
- 7. Smith, R.L. Venomous Animals of Arizona. The University of Arizona. (1982).
- Subrahmanyan, T.V. Some Indian spiders: Their seasons of prosperity. J. Bombay 1.Nat. Hist. Soc. 42(1): 217-219 (1940).